

STREET NAMING INFORMATION PACKET FOR LEON COUNTY AND THE CITY OF TALLAHASSEE, FLORIDA



Prepared by:

The Leon County
Department of Development Support
and Environmental Management
Addressing Program

April through June 2023



LEON COUNTY AND THE CITY OF TALLAHASSEE STREET NAME INFORMATION PACKET



DATE: June 22, 2023

TO: Distribution List

FROM: Lisa Scott, Leon County Addressing Program Coordinator

<u>SUBJECT:</u> This information packet contains the City of Tallahassee New Street Name

Communications for April through June 2023.

The Leon County Department of Development Support and Environmental Management has approved this information packet for both Leon County and the City of Tallahassee. A location map of each street is included for reference.

Leon County Jurisdiction

There are no outstanding street name communications pending under Leon County for this notification date.

The City of Tallahassee Jurisdiction

For address assignments under the COT jurisdiction contact their Tallahassee Growth Management Department at (850) 891-7100 or by email at: Addressing@talgov.com

New Subdivision and Street Notices:

Located in Township and Section 21-23, $1N 1W - Arbor Oaks \ a Public Subdivision$. The following streets have been approved for use but are currently undeveloped:

- Arbor Oaks Dr.
- Hobe Sound Trl.
- Great Southern Ln.
- Jupiter Ln.

Located in Township and Section 31-02, 1S 1E – *Rêve at Garden Oaks a Public Subdivision*. Special Note - Connection between Virgil Road, and Piney Z Plantation Road, does not exist for the following street names (see attached map):

- *Garden Oaks Way street currently undeveloped.*
- *Garden Oaks Ln. street currently undeveloped.*

Addendum to Lake Mary at Southwood – Located in Township and Section 31-16, 1S 1E. The following street names have been added, rescinded, or realigned based on the resubmission and approval of the preliminary plat by TGM staff. The changes are effective immediately.

New Street Names Approved:

- Hanging Branch Tree. replacing Upper Shore Dr.
- Brownstone Way realigned to replace Lower Shore Dr.
- Tree Swallow Dr. realigned to replace Double Gate Way.

Existing Street Names Unchanged:


- Cottage Farm Road unchanged.
- Chickadee Way unchanged.
- Catbird Trl. unchanged



APPROVED BY THE LEON COUNTY DEPARTMENT OF DEVELOPMENT SUPPORT AND ENVIRONMENTAL MANAGEMENT ADDRESSING PROGRAM

Arbor Oaks a Public Subdivision Located in Township and Section 21-23, 1N 1W Streets are currently undeveloped.

- 1. Arbor Oaks Dr.
- 2. Hobe Sound Trl.
- 3. Great Southern Ln.
- 4. Jupiter Ln.







TE: This product has been compiled from the most accurate source data from Leon County, the City of Tallatasees, and the Leon County Property Appraiser's Office. However, this product is for reference purposes only and is not to be construed as legal document or survey instrument. Any reliance on the information contained herein is at the user's own risk. Leon County, the City of Tallatasees, and the Leon County, the Oty of Tallatasees, and the Leon County, the Oty of Tallatasees, and the Leon County, the Otype of Tallatasees, and the Leon County, the Otype of Tallatasees, and the Leon County and the Otype of Tallatasees, and the Leon County and the Otype of Tallatasees, and the Leon County and the Otype of Tallatasees, and the Leon County is of Tal

THE CITY OF TALLAHASSEE NEW STREET NAME NOTIFICATION MAP



For additional information regarding the address range for this project contact the City of Tallahassee Growth Management Dept.at:

Addressing@talgov.com




APPROVED BY THE LEON COUNTY DEPARTMENT OF DEVELOPMENT SUPPORT AND ENVIRONMENTAL MANAGEMENT ADDRESSING PROGRAM

Rêve at Garden Oaks
A Public Subdivision
Located in Township and Section 31-02, 1S and 1E

- 1. Garden Oaks Way Street is currently undeveloped.
- 2. Garden Oaks Ln Street is currently undeveloped.

SPECIAL NOTE: CONNECTION BETWEEN VIRGIL ROAD AND PINEY Z PLANTATION ROAD DOES NOT EXIST.

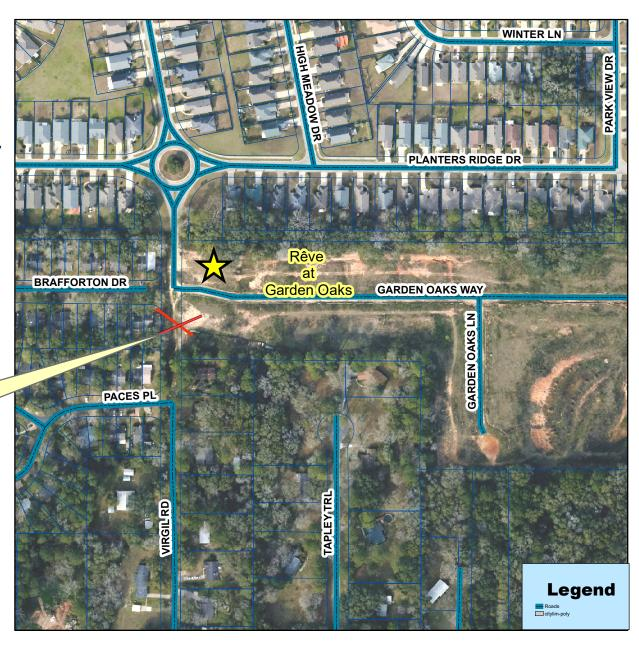






TE: This product has been complete from the most accurate source data from Leon County, the City of Tailnaissee, and the Leon County Properly Appraisar's Office. However, this product is for reference purposes only and is not to be constitude as legal document or survey instrument. Any reliance on the information contained herein is at the user's own risk. Leon County, the City of Tailahassee, and the Leon County Teor Papers Appraisers Office assume no responsibility for any use of the information contained herein or any loss researching therefore.

THE CITY OF TALLAHASSEE NEW STREET NAME NOTIFICATION MAP



For additional information regarding the address range for this project contact the City of Tallahassee Growth Management Dept.at:

Addressing@talgov.com



APPROVED BY THE LEON COUNTY DEPARTMENT OF DEVELOPMENT SUPPORT AND ENVIRONMENTAL MANAGEMENT ADDRESSING PROGRAM

ADDENDUM

Lake Mary at Southwood a Public Subdivision
Located in Township and Section 31-16, 1S and 1E
Streets are currently undeveloped.


The following street names have been added, rescinded, or realigned based on the resubmission and approval of the preliminary plat by TGM staff. The changes are effective immediately.

New Street Names Approved:

Hanging Branch Trce. - replacing Upper Shore Dr. Brownstone Way - realigned to replace Lower Shore Dr. Tree Swallow Dr. - realigned to replace Double Gate Way.

Existing Street Names Unchanged:

- 1. Cottage Farm Road unchanged.
 - 2. Chickadee Way unchanged.
 - 3. Catbird Trl. unchanged.







TE: This product has been compiled from the most accurate source data from Leon County, the City of Talishassee, and the Leon County Property Agraniser Colline. However, this product is for reference purposes only represent the control of the County of t

THE CITY OF TALLAHASSEE STREET NAME CLARIFICATION MAP



For additional information regarding the address range for this project contact the City of Tallahassee Growth Management Dept.at:

Addressing@talgov.com